Intersection Vehicle Traffic Count Data



Major Road: CORDOVA BAY RD

Minor Road:FOWLER RDMunicipality:District of Saanich

File Name: Cordova Bay Rd and Fowler Rd - March 2024

Location #: TIN001710
Count ID: 2024012
Date: March 6, 2024
Day-of-week: Wednesday

Intersection Type: 3-leg Signalized: No

Weather: Rain in AM, Cloudy, 4°

Vehicle Classification: Car, Trucks, Pedestrian, Bikes

Time of Day	Start	End	Duration
AM	7:30	9:30	2:00
MD	-	ı	-
PM	14:00	18:00	4:00
Total	7:30	18:00	6:00

Notes

Comments

Wed Mar 6, 2024

Full Length (7:30 AM-9:30 AM, 2 PM-6 PM) All Classes (Motorcycles, Lights, Single-Unit Trucks, Articulated Trucks, Buses, Pedestrians, Bicycles on Road, Bicycles on Crosswalk)

All Movements

ID: 1165146, Location: 48.532347, -123.377381,

Site Code: TIN001710



McElhanney

Provided by: McElhanney Kamloops 970 McMaster Way, 310, Kamloops, BC, V2C 6K2, CA

Leg	Cordova	Bay Rd				Sidewalk	Only	Cordova	Bay Rd				Fowler F	Rd				
Direction	Eastbour					Westbour	-	Northbou					Southboo	ınd				
Time	L	R	U	Арр	Ped*	Арр	Ped*	L	Т	U	App	Ped*	Т	R	U	Арр	Ped*	Int
2024-03-06 7:30AM	0	4	0	4	0	0	0	2	58	0	60	0	30	1	0	31	0	95
7:45AM	0	22	0	22	0	0	0	1	63	0	64	0	43	1	0	44	0	130
Hourly Total	. 0	26	0	26	0	0	0	3	121	0	124	0	73	2	0	75	0	225
8:00AM	5	22	0	27	2	0	0	2	53	0	55	0	41	1	0	42	0	124
8:15AM	1	33	0	34	0	0	1	5	67	0	72	0	60	1	0	61	0	167
8:30AM	3	38	0	41	0	0	0	9	73	0	82	0	58	0	0	58	0	181
8:45AM	4	22	0	26	0	0	0	8	83	0	91	0	51	0	0	51	0	168
Hourly Total	13	115	0	128	2	0	1	24	276	0	300	0	210	2	0	212	0	640
9:00AM	2	20	0	22	0	0	0	2	51	0	53	0	46	2	0	48	0	123
9:15AM	6	20	0	26	0	0	0	8	46	0	54	0	40	0	0	40	0	120
Hourly Total	. 8	40	0	48	0	0	0	10	97	0	107	0	86	2	0	88	0	243
2:00PM	2	19	0	21	0	0	0	6	70	0	76	0	45	1	0	46	0	143
2:15PM	3	25	0	28	1	0	0	0	55	0	55	0	38	1	0	39	0	122
2:30PM	1	22	0	23	0	0	0	4	42	0	46	0	58	2	0	60	0	129
2:45PM	1	20	0	21	1	0	0	14	77	0	91	0	56	0	0	56	0	
Hourly Total	. 7	86	0	93	2	0	0	24	244	0	268	0	197	4	0	201	0	
3:00PM	0	15	0	15	0	0	0	8	70	0	78	0	52	0	0	52	0	145
3:15PM	2	21	0	23	0	0	0	7	77	0	84	0	54	2	0	56	0	163
3:30PM		11	0	15	2	0	0	5	73	0	78	0		1	0	54	0	147
3:45PM	5	17	0	22	0	0	0	6	94	0	100	0	64	2	0	66	0	188
Hourly Total	. 11	64	0	75	2	0	0	26	314	0	340	0	223	5	0	228	0	
4:00PM	1	10	0	11	0	0	0	7	85	0	92	0	67	1	0	68	0	171
4:15PM	1	18	0	19	1	0	0	5	76		81	0	54	1	0	55	0	155
4:30PM		15	0	22	2	0	0	8	77	0	85	0	70	1	0	71	0	178
4:45PM	5	20	0	25	0	0	0	10	63	0	73	0	64	2	0	66	0	164
Hourly Total	14	63	0	77	3	0	0	30	301	0	331	0	255	5	0	260	0	
5:00PM	5	15	0	20	1	0	0	7	61	0	68	0	55	0	0	55	0	143
5:15PM	2	16	0	18	1	0	0	8	62		70	0		0	0	62	0	150
5:30PM	5	15	0	20	0	0	0	4	74		78	0	_	0	0	36	0	134
5:45PM	_	10	0	12	0	0	0	6	54		60	0		1	0	27	0	99
Hourly Total	14	56	0	70	2	0	0	25	251	0	276	0	179	1	0	180	0	526
Total		450	0	517	11	0	1	142	1604	0	1746	0	1223	21	0	1244	0	3507
% Approach	+		0%	-	-	-	-	8.1%	91.9%		-	-	98.3%		0%	-	-	-
% Total	1.9%	12.8%	0%	14.7%	-	0%	-	4.0%	45.7%	0%	49.8%	-	34.9%	0.6%	0%	35.5%	-	-
Motorcycles	0	0	0	0	-	0	-	0	2	0	2	-	2	0	0	2	-	4
% Motorcycles	_	0%		0%	-	-	-	0%	0.1%		0.1%	-	0.2%	0%		0.2%	-	0.1%
Lights		440	0	507	-	0	-	127	1559		1686	-	1186	18	0	1204	-	3397
% Lights		97.8%			-	-	-	89.4%	97.2%		96.6%	-	97.0%	85.7%		96.8%	-	96.9%
Single-Unit Trucks		6	0	6	-	0	-	4	30		34	-	16	1	0	17	-	57
% Single-Unit Trucks		1.3%		1.2%	-	-	-	2.8%	1.9%		1.9%	-	1.3%	4.8%		1.4%	-	1.6%
Articulated Trucks		0	0	0	-	0	-	1	3		4	-	4	0	0	4	-	8
% Articulated Trucks	_	0%		0%	-	-	-	0.7%	0.2%		0.2%	-	0.3%	0%		0.3%	-	0.2%
Buses		4	0	4	-	0	-	8	6		14	-	14	1	0	15	-	33
% Buses		0.9%		0.8%	-	-	-	5.6%	0.4%		0.8%	-	1.1%	4.8%		1.2%	-	0.9%
Bicycles on Road		0	0	0	-	0	-	2	4		6	-	1	1	0	2	-	8
% Bicycles on Road		0%		0%	-	-	-	1.4%	0.2%		0.3%	-	0.1%	4.8%		0.2%	-	0.2%
Pedestrians	-	-	-	-	11	-	1	-	-	-	-	0	-	-	-	-	0	
% Pedestrians		-	-	-	100%	-	100%	-	-	-	-	-	-	-	-	-	-	-
Bicycles on Crosswalk		-	-	-	0	-	0	-	-	-	-	0	-	-	-	-	0	
% Bicycles on Crosswalk	-	-	-	-	0%	-	0%	-	-	-	-	-	-	-	-	-	-	-

*Pedestrians and Bicycles on Crosswalk. L: Left, R: Right, T: Thru, U: U-Turn

Wed Mar 6, 2024

Full Length (7:30 AM-9:30 AM, 2 PM-6 PM) All Classes (Motorcycles, Lights, Single-Unit Trucks, Articulated Trucks, Buses, Pedestrians, Bicycles on Road, Bicycles on Crosswalk) All Movements

ID: 1165146, Location: 48.532347, -123.377381,

Site Code: TIN001710

[W] Cordova Bay Rd

Total: 680 517 Out: 163

In: 517

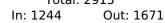


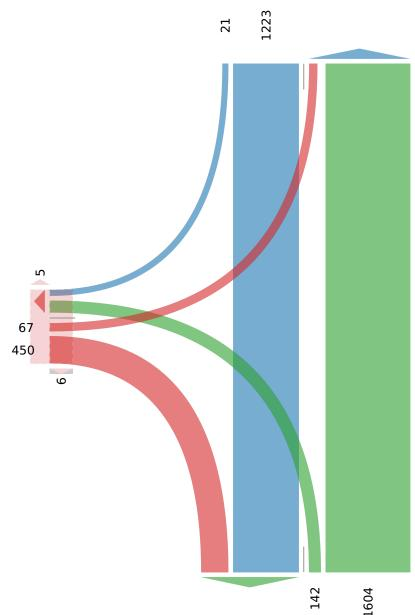
McElhanney

Provided by: McElhanney Kamloops 970 McMaster Way, 310, Kamloops, BC, V2C 6K2, CA









Out: 1673 In: 1746

Total: 3419

[S] Cordova Bay Rd

[E] Sidewalk Only

Wed Mar 6, 2024 AM Peak (8 AM - 9 AM) All Classes (Motorcycles, Lights, Single-Unit Trucks, Articulated Trucks, Buses, Pedestrians, Bicycles on Road, Bicycles on Crosswalk) All Movements

ID: 1165146, Location: 48.532347, -123.377381,

Site Code: TIN001710



McElhanney

Provided by: McElhanney Kamloops 970 McMaster Way, 310, Kamloops, BC, V2C 6K2, CA

Leg	Cordova	Bay Rd				Sidewalk	Only	Cordova	Bay Rd				Fowler R	d				
Direction	Eastbour	ıd				Westboun	d	Northboι	ınd				Southbou	ınd				
Time	L	R	U	App	Ped*	App	Ped*	L	T	U	App	Ped*	Т	R	U	Арр	Ped*	Int
2024-03-06 8:00AM	5	22	0	27	2	0	0	2	53	0	55	0	41	1	0	42	0	124
8:15AM	1	33	0	34	0	0	1	5	67	0	72	0	60	1	0	61	0	167
8:30AM	3	38	0	41	0	0	0	9	73	0	82	0	58	0	0	58	0	181
8:45AM	4	22	0	26	0	0	0	8	83	0	91	0	51	0	0	51	0	168
Total	13	115	0	128	2	0	1	24	276	0	300	0	210	2	0	212	0	640
% Approach	10.2%	89.8%	0%	-	-	-	-	8.0%	92.0%	0%	-	-	99.1%	0.9%	0%	-	-	-
% Total	2.0%	18.0%	0%	20.0%	-	0%	-	3.8%	43.1%	0%	46.9%	-	32.8%	0.3%	0%	33.1%	-	-
PHF	0.650	0.757	-	0.780	-	-	-	0.639	0.838	-	0.837	-	0.875	0.500	-	0.869	-	0.881
Motorcycles	0	0	0	0	-	0	-	0	0	0	0	-	1	0	0	1	-	1
% Motorcycles	0%	0%	0%	0%	-	-	-	0%	0%	0%	0%	-	0.5%	0%	0%	0.5%	-	0.2%
Lights	13	113	0	126	-	0	-	21	266	0	287	-	196	2	0	198	-	611
% Lights	100%	98.3%	0%	98.4%	-	-	-	87.5%	96.4%	0%	95.7%	-	93.3%	100%	0%	93.4%	-	95.5%
Single-Unit Trucks	0	2	0	2	-	0	-	1	9	0	10	-	7	0	0	7	-	19
% Single-Unit Trucks	0%	1.7%	0%	1.6%	-	-	-	4.2%	3.3%	0%	3.3%	-	3.3%	0%	0%	3.3%	-	3.0%
Articulated Trucks	0	0	0	0	-	0	-	0	0	0	0	-	1	0	0	1	-	1
% Articulated Trucks	0%	0%	0%	0%	-	-	-	0%	0%	0%	0%	-	0.5%	0%	0%	0.5%	-	0.2%
Buses	0	0	0	0	-	0	-	1	0	0	1	-	5	0	0	5	-	6
% Buses	0%	0%	0%	0%	-	-	-	4.2%	0%	0%	0.3%	-	2.4%	0%	0%	2.4%	-	0.9%
Bicycles on Road	0	0	0	0	-	0	-	1	1	0	2	-	0	0	0	0	-	2
% Bicycles on Road	0%	0%	0%	0%	-	-	-	4.2%	0.4%	0%	0.7%	-	0%	0%	0%	0%	-	0.3%
Pedestrians	-	-	-	-	2	-	1	-	-	-	-	0	-	-	-	-	0	
% Pedestrians	-	-	-	-	100%	-	100%	-	-	-	-	-	-	-	-	-	-	-
Bicycles on Crosswalk	-	-	-	-	0	-	0	-	-	-	-	0	-	-	-	-	0	
% Bicycles on Crosswalk	-	-	-	-	0%	-	0%	-	-	-	-	-	-	-	-	-	-	-

^{*}Pedestrians and Bicycles on Crosswalk. L: Left, R: Right, T: Thru, U: U-Turn

Wed Mar 6, 2024

AM Peak (8 AM - 9 AM)

All Classes (Motorcycles, Lights, Single-Unit Trucks, Articulated Trucks, Buses, Pedestrians, Bicycles on Road, Bicycles on Crosswalk) All Movements

ID: 1165146, Location: 48.532347, -123.377381,

Site Code: TIN001710

[W] Cordova Bay Rd

Total: 154 128 Out: 26



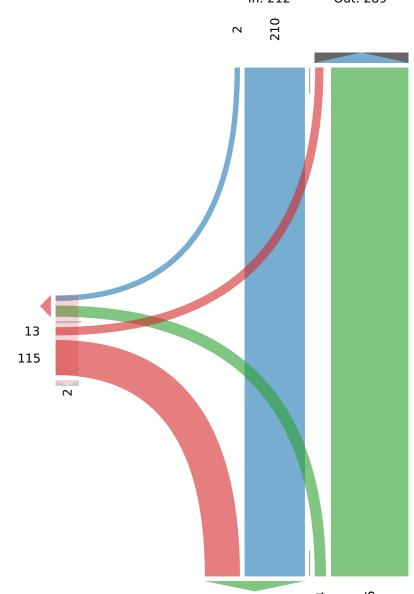
McElhanney

Provided by: McElhanney Kamloops 970 McMaster Way, 310, Kamloops, BC, V2C 6K2, CA

[N] Fowler Rd

Total: 501

In: 212 Out: 289



Out: 325 In: 300 Total: 625

[S] Cordova Bay Rd

[E] Sidewalk Only

Wed Mar 6, 2024

PM Peak (3:45 PM - 4:45 PM) - Overall Peak Hour All Classes (Motorcycles, Lights, Single-Unit Trucks, Articulated Trucks, Buses, Pedestrians, Bicycles on Road, Bicycles on Crosswalk)

All Movements

ID: 1165146, Location: 48.532347, -123.377381,

Site Code: TIN001710



McElhanney

Provided by: McElhanney Kamloops 970 McMaster Way, 310, Kamloops, BC, V2C 6K2, CA

Leg	Cordova	Bay Rd				Sidewalk (Only	Cordova	Bay Rd				Fowler R	2d				
Direction	Eastbour	nd				Westboun	d	Northboι	ınd				Southbou	ınd				
Time	L	R	U	App	Ped*	Арр	Ped*	L	T	U	App	Ped*	T	R	U	App	Ped*	Int
2024-03-06 3:45PM	5	17	0	22	0	0	0	6	94	0	100	0	64	2	0	66	0	188
4:00PM	1	10	0	11	0	0	0	7	85	0	92	0	67	1	0	68	0	171
4:15PM	1	18	0	19	1	0	0	5	76	0	81	0	54	1	0	55	0	155
4:30PM	7	15	0	22	2	0	0	8	77	0	85	0	70	1	0	71	0	178
Total	14	60	0	74	3	0	0	26	332	0	358	0	255	5	0	260	0	692
% Approach	18.9%	81.1%	0%	-	-	-	-	7.3%	92.7%	0%	-	-	98.1%	1.9%	0%	-	-	
% Total	2.0%	8.7%	0%	10.7%	-	0%	-	3.8%	48.0%	0%	51.7%	-	36.8%	0.7%	0%	37.6%	-	
PHF	0.500	0.833	-	0.841	-	-	-	0.813	0.883	-	0.895	-	0.911	0.625	-	0.915	-	0.920
Motorcycles	0	0	0	0	-	0	-	0	0	0	0	-	1	0	0	1	-	1
% Motorcycles	0%	0%	0%	0%	-	-	-	0%	0%	0%	0%	-	0.4%	0%	0%	0.4%	-	0.1%
Lights	14	58	0	72	-	0	-	25	323	0	348	-	251	4	0	255	-	675
% Lights	100%	96.7%	0%	97.3%	-	-	-	96.2%	97.3%	0%	97.2%	-	98.4%	80.0%	0%	98.1%	-	97.5%
Single-Unit Trucks	0	1	0	1	-	0	-	0	6	0	6	-	1	1	0	2	-	9
% Single-Unit Trucks	0%	1.7%	0%	1.4%	-	-	-	0%	1.8%	0%	1.7%	-	0.4%	20.0%	0%	0.8%	-	1.3%
Articulated Trucks	0	0	0	0	-	0	-	0	0	0	0	-	0	0	0	0	-	0
% Articulated Trucks	0%	0%	0%	0%	-	-	-	0%	0%	0%	0%	-	0%	0%	0%	0%	-	0%
Buses	0	1	0	1	-	0	-	1	3	0	4	-	2	0	0	2	-	7
% Buses	0%	1.7%	0%	1.4%	-	-	-	3.8%	0.9%	0%	1.1%	-	0.8%	0%	0%	0.8%	-	1.0%
Bicycles on Road	0	0	0	0	-	0	-	0	0	0	0	-	0	0	0	0	-	0
% Bicycles on Road	0%	0%	0%	0%	-	-	-	0%	0%	0%	0%	-	0%	0%	0%	0%	-	0%
Pedestrians	-	-	-	-	3	-	0	-	-	-	-	0	-	-	-	-	0	
% Pedestrians	-	-	-	-	100%	-	-	-	-	-	-	-	-	-	-	-	-	-
Bicycles on Crosswalk	-	-	-	-	0	-	0	-	-	-	-	0	-	-	-	-	0	
% Bicycles on Crosswalk	-	-	-	-	0%	-	-	-	-	-	-	-	-	-	-	-	-	-

^{*}Pedestrians and Bicycles on Crosswalk. L: Left, R: Right, T: Thru, U: U-Turn

Wed Mar 6, 2024

PM Peak (3:45 PM - 4:45 PM) - Overall Peak Hour All Classes (Motorcycles, Lights, Single-Unit Trucks, Articulated Trucks, Buses, Pedestrians, Bicycles on Road, Bicycles on Crosswalk) All Movements

ID: 1165146, Location: 48.532347, -123.377381,

Site Code: TIN001710

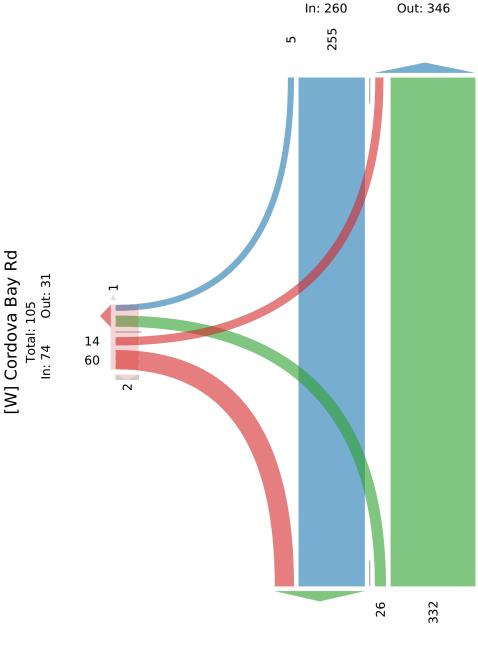


McElhanney

Provided by: McElhanney Kamloops 970 McMaster Way, 310, Kamloops, BC, V2C 6K2, CA

[N] Fowler Rd

Total: 606



Out: 315 In: 358

Total: 673

[S] Cordova Bay Rd